### **DEPUTATION IN WRITING**

### REGIONAL COUNCIL SEPTEMBER 24, 2020

Subject: King City Official Plan

Spokesperson: Cam Milani

Name of Group or person(s) being represented (if applicable):

### Brief summary of issue or purpose of deputation:

Please include these as comments for Regional Committee today on the King City Official Plan.

Attached you will find the Hamlet Plans for King City in Schedules B-K. King City's Official Plan should reflect these boundaries as their Hamlet Boundaries in their new Official Plan.

### General:

All buffers in settlement areas as defined by the Oak Ridges Moraine Conservation Plan should be determined in accordance with 21(4) of the Plan.

The City's Official Plan needs to conform to the Region's official plan, the Growth Plan and the PPS as it relates to density.

All aggregate policies need to conform to the Oak Ridges Moraine Conservation Plan and are specifically prohibited from being more restrictive than the Plan.

The hamlet boundaries are also inaccurately reflected across the entire town. They fail to recognize their historical boundaries as previously approved by King Township. These should be modified. The prime agricultural areas are also inaccurate and should be modified to meet appropriate criteria for same.

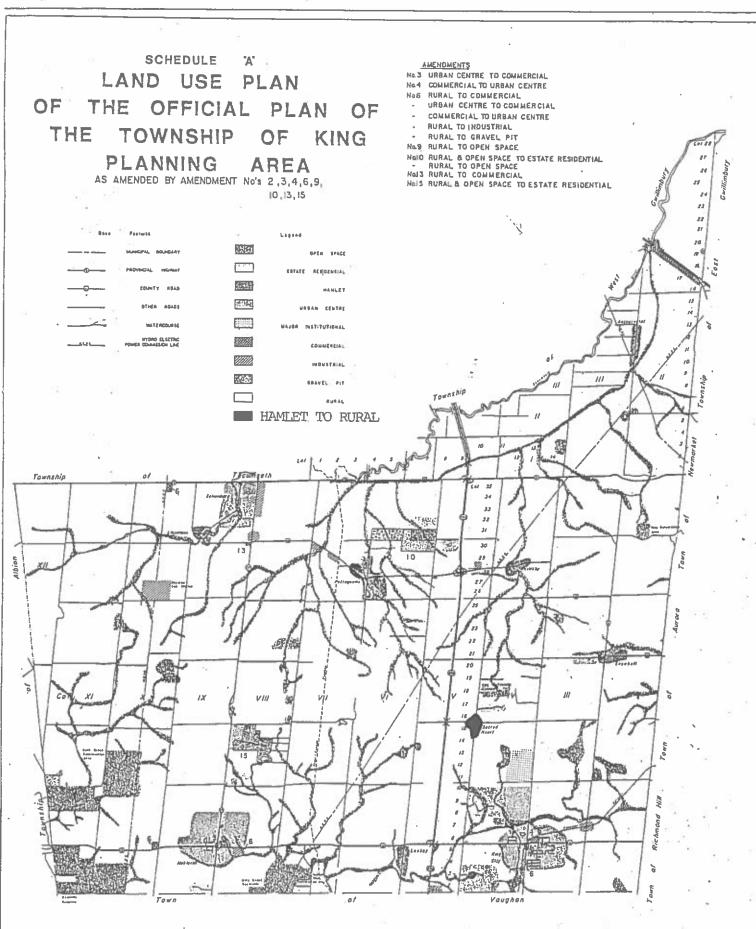
All Oak Ridges Moraine Conservation Plan policies should be accurately reflected in the Official Plan. the current draft Official Plan below is missing key sections or is unnecessarily more restrictive than the Plan permits. There is no justification for the excessive restrictive policies or the omissions.

### Site Specific

13245 Jane Street is currently before the LPAT and all Official Plan policies conflicting with the proposed development need to be modified to match. Council and staff are acutely aware of the details of such.

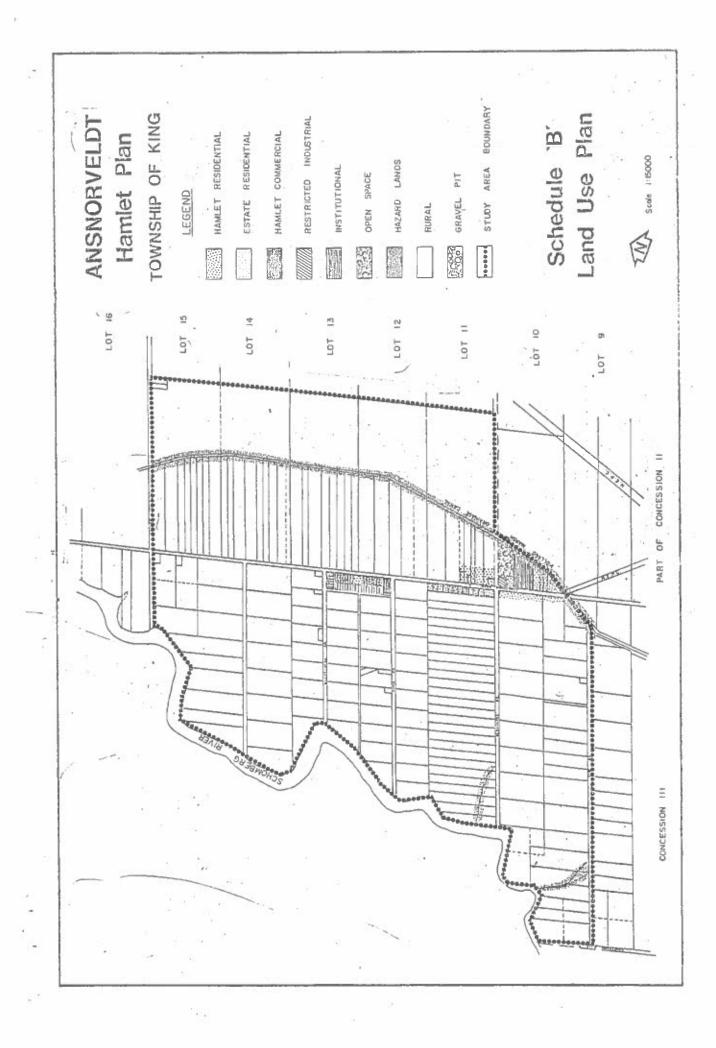
6365 Hwy 9, Schomberg. This property has been subject to a Pre-Consultation process as well as historical agreements regarding density and transportation access from church Street which are not reflected in the draft the details of which staff are aware. Further, the natural heritage boundaries do not accurately reflect the appropriate limits of development. These need to be changed.







DOTG- Date Place of the provider
of Shill the of the provider
of Shill Red balance and an avoil
of Shill the Samuelland under sat
and the Shill the Shill
orders that



## TOWNSHIP OF KING HAMLET RESIDENTIAL ESTATE RESIDENTIAL HAMLET COMMERCIAL Scole 1:7500 HAZARD LANDS RURAL CONCESSION IV LOT 29 LOT 28 LOT 27

## KETTLEBY Hamlet Plan

LEGEND

RESTRICTED INDUSTRIAL

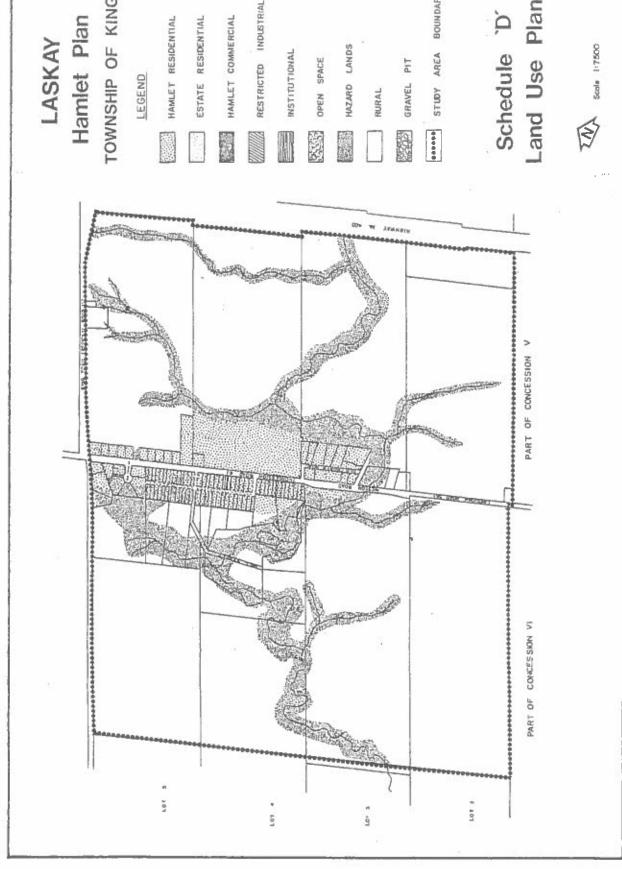
INSTITUTIONAL

OPEN SPACE

GRAVEL PIT.

STUDY AREA BOUNDARY

# Schedule 'C' Land Use Plan



## TOWNSHIP OF KING Hamlet Plan LASKAY

STUDY AREA BOUNDARY

Schedule 'D' Land Use Plan

Hamlet Plan TOWNSHIP OF KING Schedule 'E' Land Use Plan POTTAGEVILLE STUDY AREA BOUNDARY RESTRICTED INDUSTRIAL HAMLET RESIDENTIAL ESTATE RESIDENTIAL HAMLET COMMERCIAL Scale 1:12500 INSTITUTIONAL HAZARD LANDS LEGEND RURAL CONCESSION VI PART OF CONCESSION VII



## TOWNSHIP OF KING Hamlet Plan SNOWBALL

LEGEND

HAMLET RESIDENTIAL

ESTATE RESIDENTIAL

HAMLET COMMERCIAL

RESTRICTED INDUSTRIAL

INSTITUTIONAL

HAZARD LANDS

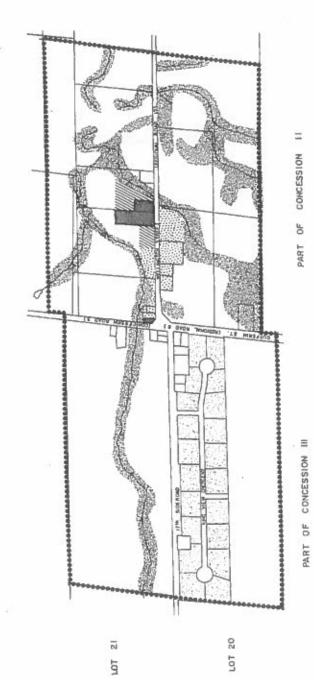
RURAL

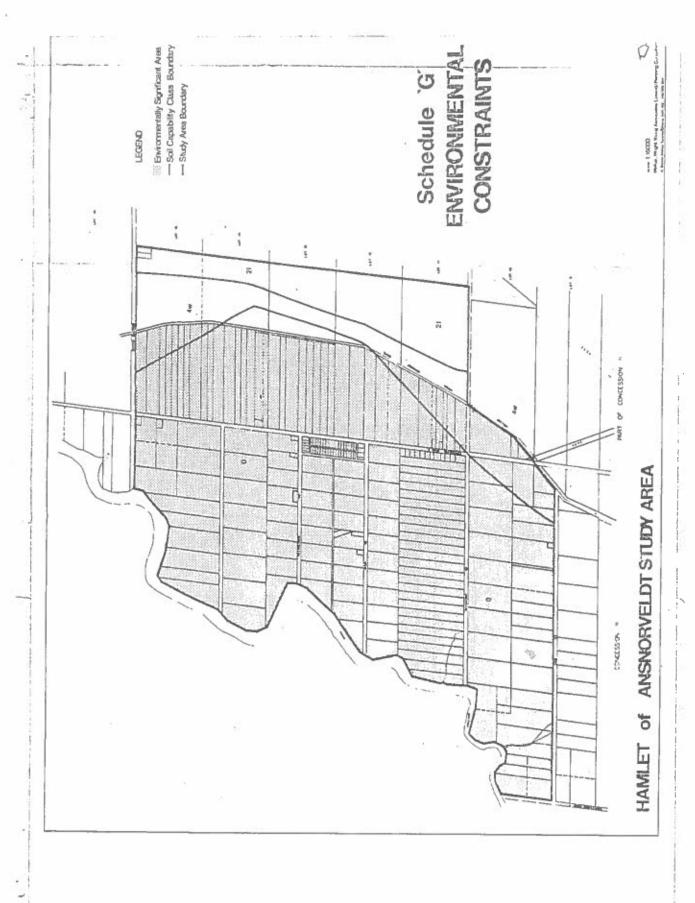
GRAVEL PIT

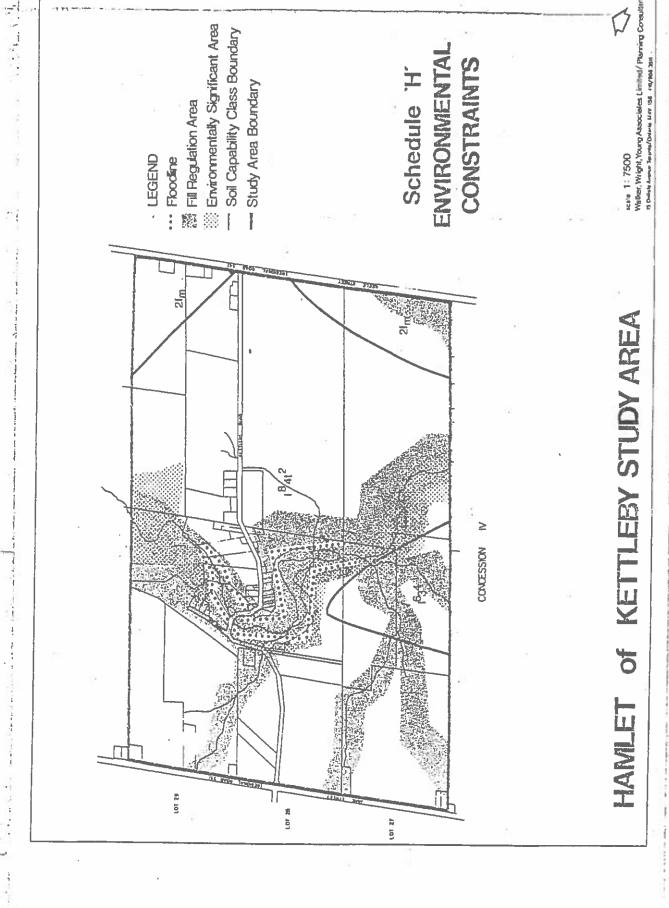
beesed STLDY AREA BOUNDARY

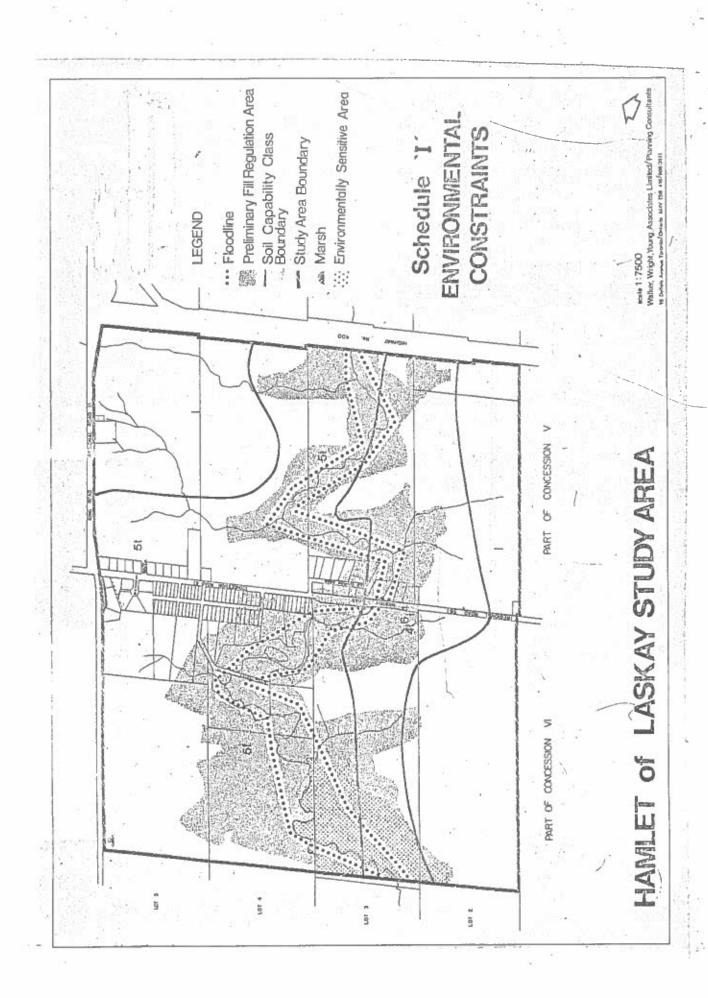
## Land Use Plan Schedule 'F'

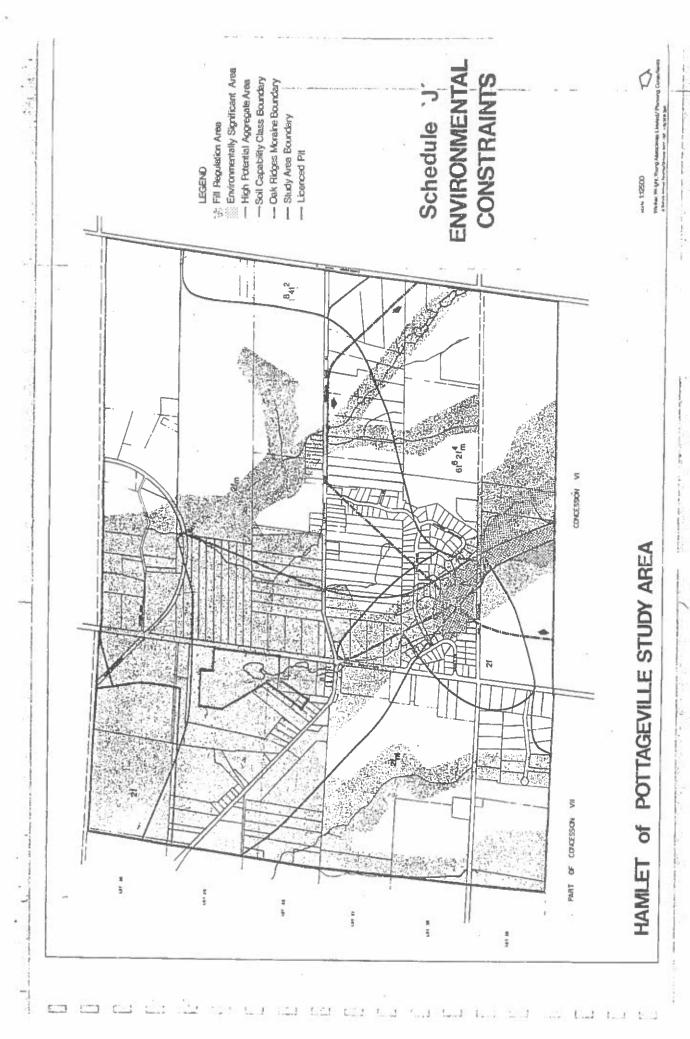












NOTE: The online Shewball Shaly Area is within the Calu Ridges Morahra as identified in the Region of York Oak Ridges Morahra Shady. Marker, Wright, Warrg Associates Linshed/Planning Coreustants - Soil Capability Class Boundary ENVIRONMENTAL CONSTRAINTS - Study Area Boundary Schedule 'K' 器 Fill Regulation Area LEGEND of SNOWBALL STUDY AREA CONCESSION ž PART CONCESSION HAMILET 6 PART 10130

\_\_\_\_)